

#### **CONTENTS**

Our approach and research activities	1
Why are deltas important?	6
What we have done	8
What we have done: economic modelling	10
What we have done: integrated assessment modelling	12
Present situation in deltas	14
At risk from climate change - sea level rise, coastal erosion, flooding, salinization	16
Deltas play a key role in national economies	18
Migration from rural areas to nearby urban areas is a continuing trend, driven largely by	
economic opportunity	20
Migration has consequences in both sending and receiving areas	22
Environment is a proximate cause of migration	23
Displacement and planned relocation	24
Adaptation is occurring now	30
Livelihood adaptations	31
Structural adaptations	3.
Migration as an adaptation	34
Sub-optimal policy and implementation framework for migration and adaptation	36
Future situation in deltas	38
Impacts of 1.5°C temperature increase	40
Climate change will lead to significant economic losses by 2050	42
More adaptation will be needed	4
Modelling what determines adaptation decisions	40
Influential drivers of adaptation decisions by male- and female-headed households	4
Engagement and impact	50
Raising the profile of delta residents with parliamentarians (Volta)	52
Inputs to the Coastal Development Authority Bill (Volta)	5.
Requested to provide inputs to policy and highlighting delta migration (Mahanadi)	54
Partnership with the West Bengal State Department of Environment (Indian Bengal delta)	5
Capacity building	56
Outputs	63
DECCMA team members	72



#### WHY ARE DELTAS IMPORTANT?

Deltas are home to 500 million people worldwide and known as a climate change "hotspot" - a place where high exposure to climate stresses coincides with high levels of vulnerability.

DECCMA has been undertaking research on climate and environmental change, migration and adaptation in three delta systems: the transboundary
Ganges-Brahmaputra-Meghna
megadelta (comprising the
Indian Bengal delta, as well as
the bulk in Bangladesh), the
Mahanadi delta in India, and the
Volta in Ghana.





1. Volta delta in Ghana



2. Mahanadi delta in India



3. Ganges-Brahmaputra-Meghna megadelta, compising the Indian Bengal delta (outlined in purple) and the bulk in Bangladesh (outlined in red)

#### WHAT WE HAVE DONE

In each delta we have done the following activities:

- A Risk mapping based on the IPCC framework (hazard, sensitivity, vulnerability, adaptive capacity)
- Analysed how environmental shocks and change affects economic output, employment and linkages, using macroeconomic models and scenarios
- ▲ Investigated adaptation strategies and migration behaviour across the deltas through surveys of women and men in more than 5000 households in areas from low to high exposure to natural hazards
- Investigated the multiple dimensions of well-being and the lived experience of migrants in cities of the deltas through surveys of more than 2500 migrants in seven destination cities and towns.
- ▲ Compiled inventories of documented adaptation
- ▲ Reviews of governance and policy

This common approach allows us to compare across deltas.



Conducting interviews in Ramgoti, Bangladesh

(Photo: DECCMA Bangladesh)

Conducting interviews in Indian Bengal delta

(Photo: Victoria Price)

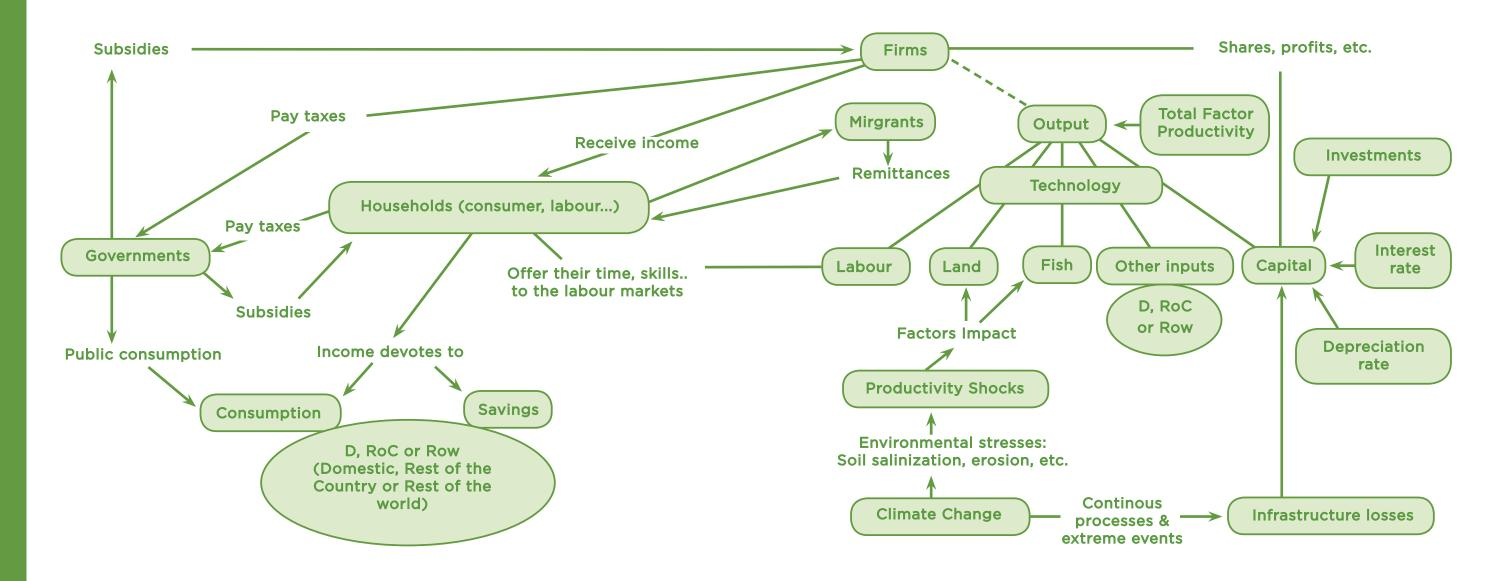
Conducting participatory exercises in the Mahanadi delta

(Photo: Giorgia Prati)

## WHAT WE HAVE DONE: ECONOMIC MODELLING

▲ Developed a Computable General Equilibrium (CGE) model (Delta-CGE) based on custom Social Accounting Matrix and Input-Output tables to investigate delta economies under different climate scenarios and adaptation policy directions.

### Structure of the Delta-CGE model to determine economic impacts of climate change



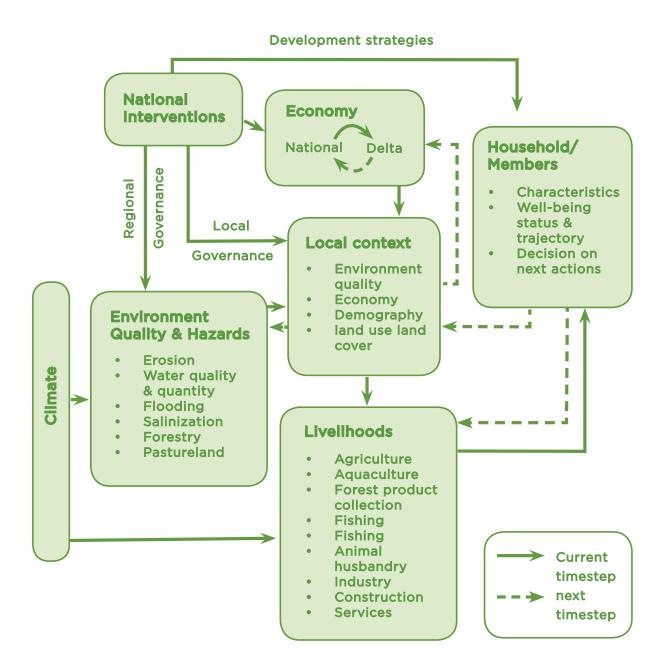
More information:

Arto, I., García-Muros, X. Cazcarro, I., González-Eguino, M., Markandya, A., Hazra, S. 2019. <u>The socioeconomic future of deltas in a changing environment</u>. Science of the Total Environment 648, 1284-1296.

#### WHAT WE HAVE DONE: INTEGRATED ASSESSMENT MODELLING

- ▲ Developed a conceptual model to investigate plausible future household migration and adaptation patterns
- Combined bio-physical and socio-economic models in a quantitative framework to investigate the causal relationships resulting in migration and/or adaptation. The integrated model links across scales, from the high level (national and regional interventions and economy) down to the household level and individual decisions. It uses the (empirical and simulated) knowledge generated within DECCMA. Our hybrid model framework is designed to be computationally efficient utilising both process-based and statistical methods. The outputs of the integrative model are designed to inform the consequences of different adaptation policy directions on household behaviour.

#### Structure of DECCMA's integrated assessment model



#### More information:

Lazar, A.N., Nicholls, R.J., Payo, A., Adams, H., Mortreux, C., Suckall, N., Vincent, K., Hazra, S., Amisigo, B.S., Rahman, M., Haque, A., Adger, W.N., Hill, C.2015. <u>A method to assess migration and adaptation in deltas:</u>
<u>A preliminary fast track assessment, DECCMA Working Paper, Deltas, Vulnerability and Climate Change:</u>
<u>Migration and Adaptation, IDRC Project Number 107642. Available online at: www.deccma.com</u>

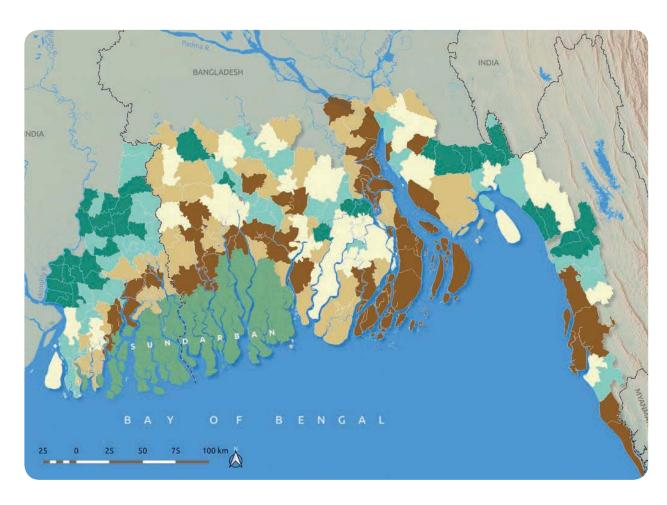


#### AT RISK FROM CLIMATE CHANGE - SEA LEVEL RISE, COASTAL EROSION, FLOODING, SALINIZATION

DECCMA has conducted the first transboundary assessment of climate change in the Ganges-Brahmaputra Meghna delta in Bangladesh and India. The delta has a population of nearly 57 million and is exposed to a range of hazards including sea level rise, coastal erosion, flooding and salinization, often exacerbated by climate change and other stresses. An assessment of social vulnerability helps to environmental changes, and can serve as guide to inform adaptation actions.

The sub-district level assessment (Upazila level in Bangladesh and Community Development Block in India) is based on Principal Component Analysis of census data from each country. It shows that a social vulnerability gradient exists across the coast, with the most vulnerable communities on the delta margin. Looking at change over time from 2001-11 shows that efforts to address poverty, generate nonfarm employment or improve health and sanitation status have played a role in reducing social vulnerability. However, major cyclones such as Sidr (2007) and Aila (2009) and other climatic hazards have increased social vulnerability in some subdistricts.

## Assessment of levels of sub-district level social vulnerability in the transboundary Ganges-Brahmaputra-Meghna delta in Bangladesh and India





More information.

Das et al., 2018. Assessment of spatio-temporal dynamics of social vulnerability in Ganges-Brahmaputra-Meghna delta, Draft, in preparation

16

## DELTAS PLAY A KEY ROLE IN NATIONAL ECONOMIES

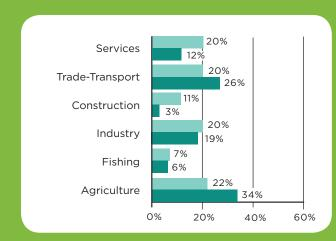
Deltas are significant contributors to the national economies of Bangladesh, India and Ghana. They supply, and sometimes add value to, natural resources such as agriculture and fishing, which comprise 16-29% of the GDP in the deltas. Input-Output Analysis shows that other activities such as services, trade and transportation account for 50% of the income in Asia and 40% in the Volta. In terms of employment, however, the role of the primary sector in the economy is more relevant than in terms of GDP. The share of the employment engaged in the primary sector ranges from 32% in the Indian Bengal delta to 58% in Mahanadi. This difference between the sectoral distribution in GDP and that of employment is the consequence of the low productivity of the agricultural

sector, in which subsistence production dominates, compared to other economic activities.

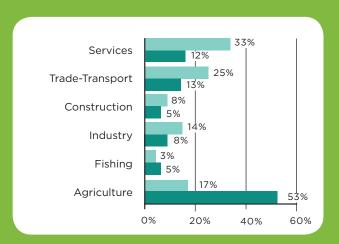
Looking at the breakdown of contribution to GDP and employment also enables analysis of the potential sectoral impacts of changing deltas - for example what would happen if there is a disappearance of agriculture. The integration of agriculture with other sectors means that the indirect effects of loss of agriculture would be higher in the Volta (8.3%) and GBM (over 5%) compared with the Indian deltas. These indirect losses are linked to the importance of the food processing industry, and in the GBM also due to textiles and leather transformation.

#### Distribution of GDP and employment by sector and delta, 2011

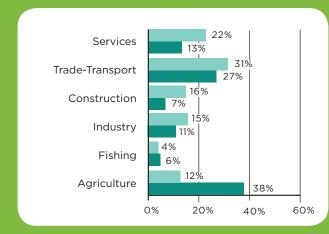
#### Volta GDP and employment



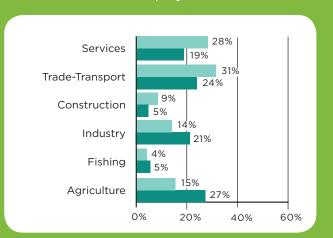
#### Mahanadi GDP and employment



#### Ganges-Brahmaputra-Meghna GDP and employment



#### Indian Bengal delta GDP





#### More information:

Cazcarro, I., Arto, I., Hazra, S., Bhattacharya, R.N., Adjei, P.O-W., Ofori-Danson, P.K., Asenso, J.K., Amponsah, S.K., Khondker, B., Reihan, S., Hosser, Z. 2018. Biophysical and socioeconomic state and links of deltaic areas vulnerable to climate change: Volta (Ghana), Mahanadi (India) and Ganges-Brahmaputra-Meghna (India and Bangladesh). Sustainability 10(3), 893.

# MIGRATION FROM RURAL AREAS TO NEARBY URBAN AREAS IS A CONTINUING TREND, DRIVEN LARGELY BY ECONOMIC OPPORTUNITY

People have always been mobile within deltas. The natural environment in deltas is very dynamic and mobility is one way to manage this. Rural-urban internal migration predominates, and economic reasons are cited by migrants as the primary reason for their migration – for example the opportunity for employment. Migration patterns are also strongly gendered. The majority of migrants are men, and in all three countries over three quarters of

migrants move within their own countries. Women tend to move for family reasons (for example to join a spouse, or to get married). Evidence from the Indian Bengal delta shows that gender differences in migration patterns reflect the gendered nature of the labour market. Men tend to move to the peri-urban areas, where they find opportunities in the construction industry; whereas women tend to move to the centre of the city to work as domestic helpers.





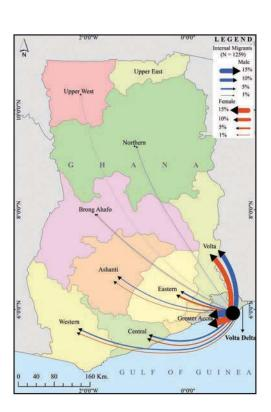
Destinations of internal male and female migrants from the Indian Bengal (left) and Mahanadi (right) deltas

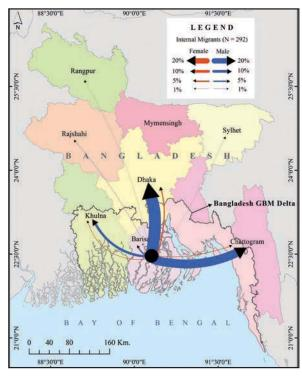


### MIGRATION HAS CONSEQUENCES IN BOTH SENDING AND RECEIVING AREAS

The implications of migration depend on the circumstances under which it has taken place. In particular, implications depend on whether migration is voluntary or involuntary – the latter being when people do not really wish to move but do so due to an absence of options in their home location. Involuntary migration can contribute to urban centres

becoming crucibles of risk, with poverty in terms of material status and perceived well-being (even if the ability to remit money back home improves material well-being in migrant-sending areas). Voluntary migration is more likely to be deemed successful by migrants and families left behind.





Destination of internal male and female migrants from the Volta (left) and Ganges-Brahmaputra-Meghna (right) deltas

### ENVIRONMENT IS A PROXIMATE CAUSE OF MIGRATION

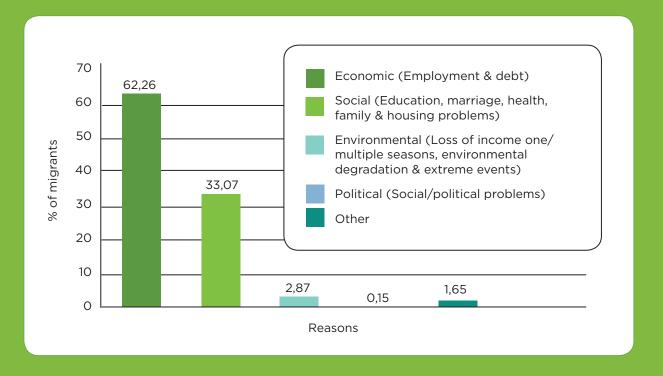
Only a small proportion of respondents (less than 3%) singled out an environmental cause as the main reason for their migration.

However, one third of all households with migrants perceived that there was an increased exposure to environmental hazards, and between 40-80% of the respondents across the four deltas associated environmental factors with more insecure livelihoods.

So rather than having a direct effect, climate and environment affect migration because they

affect people's ability to earn a living, particularly for slow-onset environmental hazards such as drought and coastal erosion. In the Volta delta, for example, there is a strong positive association between perceived impact of droughts on economic security of livelihood and migration.

In our deltas we also find evidence of whole households that have been displaced as a result of environmental change, for example erosion and flooding.



Main reason for migration across all four deltas as reported by household heads (N=1803)

## DISPLACEMENT AND PLANNED RELOCATION

#### Displacement and resettlement in the Mahanadi delta


After watching land and houses in Satavaya Gram Panchayat fall into the sea, the state government of Odisha has taken a pioneering and "humanitarian approach" to relocation. Since the 1970s eleven villages within the Rajnagar block have been eroded and at present a further five exist with an imminent fear of being swept into the sea or buried under the sand.

#### A "humanitarian approach" to resettlement

No in-situ adaptation measures were feasible in Satavaya, leaving resettlement as the only option to save the lives of the people residing in these villages. The communities from the five villages of Satavaya, Kanhupur, Barahipur, Magarakanda and Rabindrapalli under the Satavaya Gram Panchayat are being relocated 9 kilometres inland in the village of Bagapatia under the Gupti Gram Panchayat.

#### Land, houses and amenities provided

Resettled citizens are entitled to receive funds for constructing concrete houses with proper sanitation facilities. Electricity, drinking water, drainage, and connectivity have been improved. Community facilities have also been provided, including schools, a rural mother and child care centre, cyclone shelter, crematorium and temple. There is also a market place for trading, and a bus stop to ensure connectivity with other places.



The rapidly eroding coastline of Satavaya, Odisha causes houses and land to be washed into the sea

In addition to erosion, steadily encroaching sands can also make houses uninhabitable

Traditional
"kutcha" houses
made of mud
and thatch are
easily eroded
and damaged by
floods

24

Houses under construction in Bagapatia.

#### Challenges of the resettlement process

The resettlement process has led to challenges for the government and the citizens. For the government, the major hurdle was getting a suitable plot of land for relocating 571 families. At the initial stages, negotiating with some elderly citizens was difficult to convince them to move. Some residents of the eroded settlements are migrant workers in Kerala and coordinating with them has been complex. For the communities relocated to Bagapatia, only homestead land has been provided and allotment of agricultural land is still under consideration at the government level. Most of the resettled citizens previously relied on agriculture as their primary livelihood option and without any cultivable land at Bagapatia, they have lost their ability to make a living. The distance from the coast also means that they are no longer able to fish.

#### Lessons learned for future resettlement

The experience of resettlement from Satavaya to Bagapatia highlights three lessons for the future. The first is the need for provision in resettlement and rehabilitation legislation and policies for people displaced by environmental factors. The second is that livelihood provision and support should take place concurrently with provision of homestead land and housing. The third is that a single nodal agency - or task team - from the beginning may facilitate coordination and expedite an effective and efficient process.

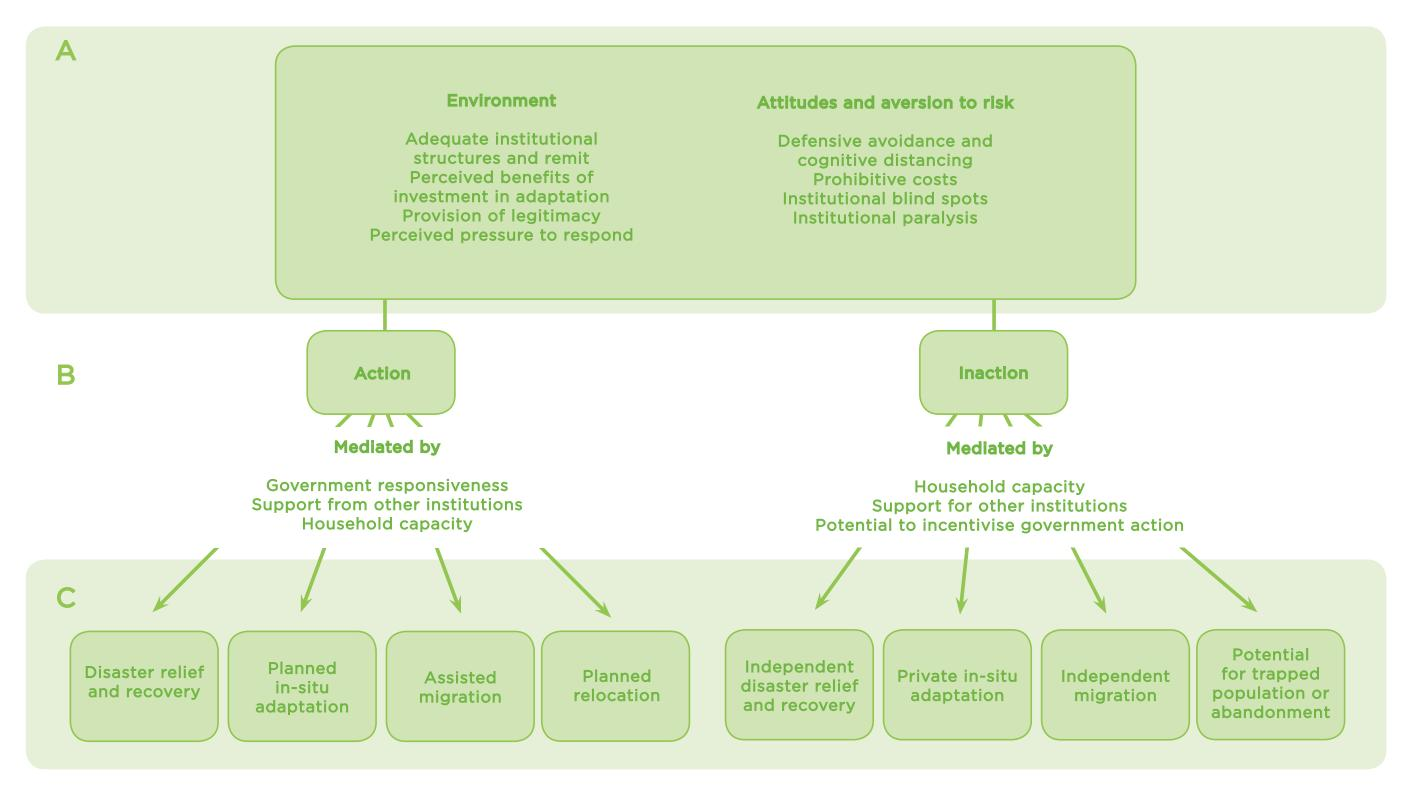
Local women in Satavaya catch fish from the nearby sea for their daily subsistence, which will no longer be possible once they move to

Overhead tank for drinking water, cyclone shelter, and electrical lines at Bagapatia



#### How do governments decide when relocation should occur?

This conceptual model highlights how different factors interact to create uneven government responses to communities threatened by environmental change. Upper panel A: determinants of decisions; Middle panel B: decisions; Lower panel C: Outcomes for communities.



More information

Mortreux, C., Safra de Campos, R., Adger, W.N., Ghosh, T., Das, S., Adams, H., Hazra, S. 2018. <u>Political economy of planned relocation</u>: A model of action and inaction in government responses. Global Environmental Change 50, 123-132.

#### ADAPTATION IS OCCURRING NOW

There are both structural and livelihood adaptations in operation in the deltas.

In Bangladesh, the three most frequent household adaptations made in the last five years are:



The use of loans



Planting trees around the home



Modifying the house

#### In the Indian Bengal delta, the top three are:



Changing the amount of fertiliser used on the farm



Making changes to irrigation practices



The use of loans

#### In the Mahanadi the top three are:



Changing the amount of fertiliser used on the farm



The use of loans



Planting trees around the home

#### In the Volta delta the top three are:



Buying or selling farming tools



Changing the amount of fertiliser used on the farm



Diversifying crops

#### LIVELIHOOD ADAPTATIONS

The particular mix of adaptations employed in each delta varies.



Agricultural adaptation: Use of fertiliser in the Indian Bengal delta (Photo: Sumana Banerjee)



Agricultural adaptation: Salt-tolerant rice varieties

#### More information:

Hossain, M.A.R., Ahmed, M., Ojea, E., Fernandes, J.A. 2018. <u>Impacts and responses to environmental change in coastal livelihoods of south-west Bangladesh.</u> Science of the Total Environment 637-638, 954-970. Islam, M.A., Akber, M.A., Ahmed, M., Rahman, M.M., Rahman, M.R. 2018. <u>Climate change adaptations of shrimp farmers: a case study from southwest coastal Bangladesh, Climate and Development.</u>
Saha, D., Hossain, M.S.S., Mondal, M.S., Rahman, R. 2016. <u>Agricultural adaptation practices in coastal Bangladesh: Response to climate change impacts, Journal of Modern Science and Technology 4(1), 63-74.</u>

31



Agricultural
adaptation: Use
of irrigation for
shallot farming in

(Photo: Katharine Vincent)

Integrated farming: Fish cultivation in the water channels and vegetable cultivation on the dykes

(Photo: Tuhin Ghosh

Diversifying livelihoods away from crops and fishing in the Indian Bengal

(Photo: Farha Naaz

#### STRUCTURAL ADAPTATIONS

Structural adaptations are often essential to stabilise mobile land and protect infrastructure and livelihoods. Structural adaptations in evidence in Bangladesh, India and Ghana include embankments, sea walls and flood gates. Houses are often modified to withstand flood risk – for example being raised or situated on concrete plinths.

Cyclone shelters are present in the Asian deltas to reduce disaster risk.



Volta sluice gate (Photo: Katharine Vincent)





Breakwater, Volta, Keta, Ghana (Photo: Katharine Vincent)



Embankment construction in the Indian Bengal delta (Photo: Shouvik Das)

2



#### Migration was used as an adaptation response in all three deltas:

27% 18% 24% 13%

Bangladesh Indian Mahanadi Volta
Bengal delta

Interestingly, though, migration was not among the top three strategies deemed to be successful adaptations in any of the deltas.





## SUB-OPTIMAL POLICY AND IMPLEMENTATION FRAMEWORK FOR MIGRATION AND ADAPTATION

Governments seem averse to recognising migration and many countries have a "policy gap". In India there is an almost complete absence of policy addressing migration. The lack of customary legal frameworks may discourage people from moving because they fear the loss of their land (e.g. in the Indian Bengal delta).

Examination of around 30 policy documents and laws took place in each delta to assess the state of both policy and legal frameworks (including customary frameworks) relevant to migration and to climate change adaptation more generally, and highlights where these frameworks are good (green), reasonable (yellow) and poor (red).

Even those areas that were assessed as being strong may potentially be sources of problems from the adaptation perspective. For example, Disaster Risk Reduction approaches are generally strong where they are most relevant – in Bangladesh and India mainly – but they are undermined somewhat by the fact that the human rights frameworks as they relate to

internally displaced persons are generally inadequate. So those migrating as a result of disasters may not be protected in the areas they migrate (or are moved) to.

Similarly the extent of policy implementation is often imperfect, with common issues across deltas relating to unrealistic timeframes and inadequate resources (contributing to suboptimal monitoring and evaluation). Policy frameworks for adaptation are not necessarily supported by legal frameworks.

There is increasing evidence of awareness of gender issues in policy making but it is not yet adequate. Female participating in policy-making processes is poor (reiterated by the fact that between 69-89% of respondents on our survey investigating policy implementation barriers were male); the connections between climate change and sectoral vulnerabilities as they differentially affect men and women are not being made; and enforceable implementation of policy objectives on gender is not as good as it might be.

#### Evaluation of the policy framework for different spheres in each delta

	Human Rights - Gender	Human Rights for Displaced Persons	Natural Resource Mgmt. Ecosystem Approach	Natural Resource Mgmt. Land tenure	Natural Resource Mgmt. Water Resource	Disaster Risk Mgmt. / Response	Climate Change Adaptation
Bangladesh							
Ghana							
Indian Bengal delta							
Mahanadi							
Good Reasonable ■ Poor							

#### More information:

Ghosh, A.K., Dey, S., Hazra, S., 2016. Review of national adaptation policies, India, DECCMA Working Paper, Deltas, Vulnerability and Climate Change: Migration and Adaptation, IDRC Project Number 107642. Available online at: <a href="https://www.deccma.com">www.deccma.com</a>

Ghosh, A.K., Hazra, S., Dey, S., 2016. Review of national adaptation policies, India, DECCMA Working Paper, Deltas, Vulnerability and Climate Change: Migration and Adaptation, IDRC Project Number 107642. Available online at: <a href="https://www.deccma.com">www.deccma.com</a>

Hazra, S., Dey, S., Ghosh, A.K. 2016. Review of Odisha State Adaptation Policies, Mahanadi Delta. DECCMA Working Paper, Deltas, Vulnerability and Climate Change: Migration and Adaptation, IDRC Project Number 107642. Available online at: <a href="https://www.deccma.com">www.deccma.com</a>

Mensah, A., Anderson, K., Nelson, W., 2016. Review of Adaptation Related Policies in Ghana, DECCMA Working Paper, Deltas, Vulnerability and Climate Change: Migration and Adaptation, IDRC Project Number 107642. Available online at: <a href="https://www.deccma.com">www.deccma.com</a>





#### IMPACTS OF 1.5°C TEMPERATURE INCREASE

The Paris Agreement commits Parties to the United Nations Framework Convention on Climate Change to limit global average temperature increase to 2°C, with a vision of limiting to 1.5°C. We looked at the likely impacts of sea level rise in Bangladesh depending on how much the global average temperature increases.

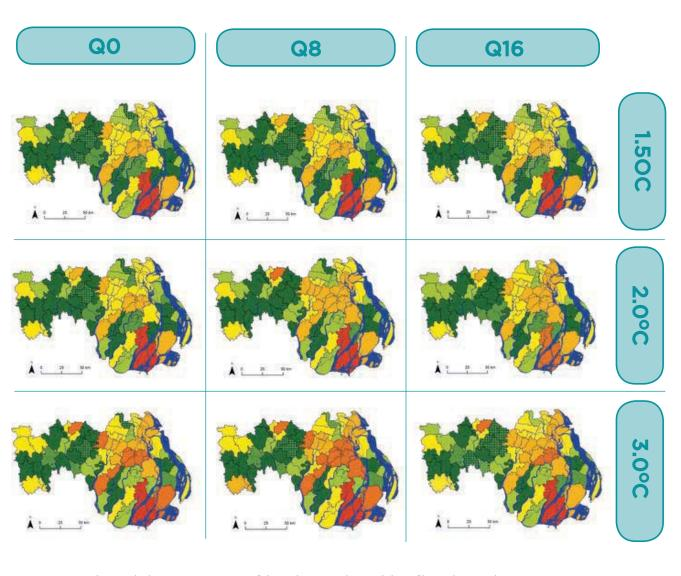
We are likely to reach a global average temperature increase of 2°C before 2033. This temperature increase will bring with it an increase in sea level of between 5-14cm. Until 2040 the differences that are likely from a 1.5°C increase and a 2°C increase are indistinguishable largely due

to the year on year variability that is already characteristic of deltas.

If the temperature increase reaches 3°C, some of consequences more than double. The area of land flooded is more than 2.5 times greater with a 3°C increase in global temperature than it is if the increase is limited to 1.5°C.

Those at greatest risk in Bangladesh are in the central regions and northeast, where there are fewer polders to protect the land from rising seas. Polders are planned in this area to manage flooding and rising water levels.

Average decadal mean area submerged due to monsoon flooding under a 1.5, 2 and 3°C increase in temperature (assuming no flood protection/adaptation)



Average decadal mean area of land inundated by flooding (km²)



Upazilas where maximum flooding is greater thans four rimes the mean.

Waterways

Brown S., Nicholls R.J, Lázár A., Sugata H., Appeaning Addo K., Hornby D.D., Hill C., Haque A., Caesar J. and Tompkins E., 2018. What are the implications of sea-level rise for a 1.5°C, 2°C and 3°C rise in global mean temperatures in vulnerable <u>deltas?</u> Regional Environmental Change 18(6), 1829-1842, DOI: 10.1007/s10113-018-1311-0



#### CLIMATE CHANGE WILL LEAD TO SIGNIFICANT ECONOMIC LOSSES BY 2050

In the context of a changing climate, the Computable Generalised Equilibrium (Delta-CGE) model shows the net impacts of shocks on agriculture (losses in terms of land availability and crop yield), fisheries, and infrastructure, with and without adaptation options. In the Mahanadi the main shocks are found in infrastructure, accounting for 11% cumulative

loss in GDP per capita, or 0.25% GDP per capita in the whole of India. In the Volta the effects on fisheries are relatively more important, whilst in the Ganges-Brahmaputra-Meghna agriculture is the sector with the biggest economic impacts, accounting for 10% cumulative loss in GDP per capita, or 2% GDP per capita reductions in the rest of the country.

#### CUMULATIVE LOSS OF GDP PER CAPITA BY SECTOR BY 2050

Delta	Infrastructure	Agriculture*	Fisheries
Mahanadi	11%	2-7%	0.09%
Indian Bengal delta	7%	4-8%	0.33%
Volta	2%	3-7%	0.85%
Ganges- Brahmaputra- Meghna	9%	8-11%	0.36%

<sup>\*</sup> Conditioned on whether CO<sub>2</sub> fertilization and good management practices take place or not.



Fisheries in Bangladesh (Photo: RMMRU)



#### MORE ADAPTATION WILL BE NEEDED

Adaptation can effectively reduce the magnitude of projected impacts. For agriculture, embankments and protection and restoration of mangroves could reduce projected economic losses by about 2% in the Indian deltas. In the Volta delta, the effects from the expected shocks on fisheries could be reduced by housing for fisheries, establishment of fish seed hatcheries, and further development of retail fish markets and allied infrastructure.


Early infrastructure protection and capital investment and linked forms of adaptation are effective and less costly than having to remediate post disaster. At household level, the vast majority of adaptations link to accessing loans/ microfinance. Male and femaleheaded households do not use the same adaptations – recognition of this shows how to support genderequitable adaptation.

Bangladesh, Ghana and India all have climate change policies in place and have integrated adaptation into other policies and plans to various extents. The recently-approved Bangladesh Delta Plan 2100 is an adaptive delta management planning process that will support adaptation to climate change, and Odisha is finalising the second version of its State Action Plan on Climate Change. DECCMA's results are informing both of these plans.

#### More information:

Suckall, N., Tompkins, E.L., Nicholls, R.J., Kebede, A.S., Lázár, A.N., Vincent, K., Allan, A., Chapman, A., Rahman, R., Ghosh, T., Hutton, C., Mensah, A. 2018. A framework for identifying and selecting long term adaptation policy directions for deltas. Science of the Total Environment 633, 946-957

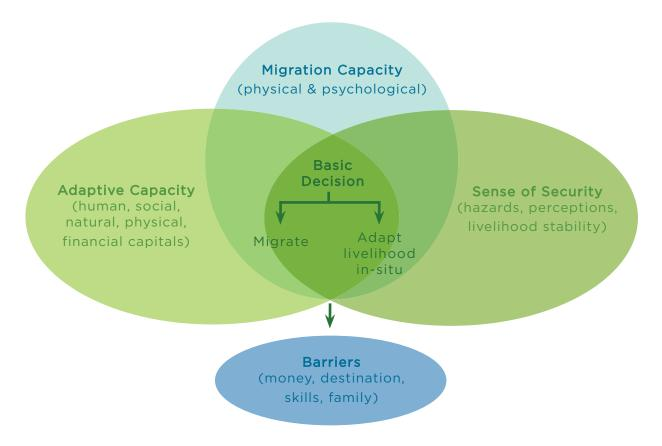
Tompkins, E.L., Vincent, K., Nicholls, R.J., Suckall, N. 2018. Documenting the state of adaptation for the global stocktake of the Paris Agreement. WIREs Climate Change c545.



### MODELLING WHAT DETERMINES ADAPTATION DECISIONS

We have developed a Bayesian network model for coastal Bangladesh that models with good accuracy the relative influence of household structure, mobility, remittances and environmental stress on household decision-making (focusing on adaptation and migration), and the mediating influence of the gender of the

household head. This helps us to understand what could be done to improve the likelihood of households adapting in-situ, taking into account the different factors that affect decisions of male- and female-headed households.



The drivers that affect the decision to adapt livelihoods in-situ or migrate

#### INFLUENTIAL DRIVERS OF ADAPTATION DECISIONS BY MALE- AND FEMALE-HEADED HOUSEHOLDS

The model shows that the conditions under which individuals use migration as an adaptation to environmental risk are socially differentiated and contextually contingent. These conditions can be described by financial, physical, natural, human, social and psychological indicators describing the adaptive capacity, migration capacity and sense of security of the household.

In-situ livelihood adaptations (such as intensification and diversification of crops) are dominantly natural capital and environmental security-related. On the other hand, migration decisions are deeply rooted in financial and human capitals. Interestingly, environmental hazards are only important for financial and structural adaptations. However, hazards and environmental changes have an indirect effect on all decisions through affecting

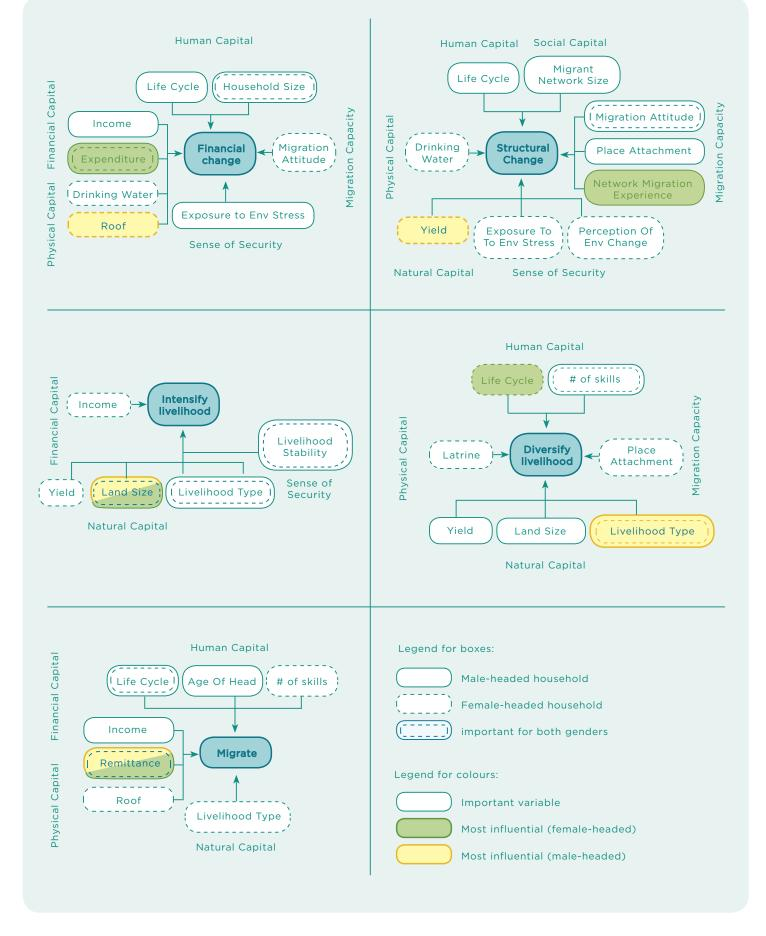
total income and through livelihood potential (i.e. yield and livelihood stability).

There are important gender differences in what drives decisions for male- and femaleheaded households. Even though wealth is important for both household types, when adaptation decisions are made by male-headed households they are influenced by cash flow (income/expenditurebased financial capital). whereas for female-headed households every single decision is associated with physical capital indicators (e.g. material of roof). Since incomes and expenditures can be highly variable, this means that adaptive responses by male-headed households are contingent upon sufficient access to financial capital. On the other hand, femaleheaded households make more conscious decisions based on their long-term

financial capabilities (i.e. asset quality) and have lower numbers of recorded adaptations.

Human capital is an important factor affecting household decisions for both male- and female-headed households, but in different ways. For male-headed households, the household structure and the age of head are most important, whereas for female-headed households

their number of skills and the household size are most influential. This shows that male-headed households probably adapt more easily as time progresses purely based on their lifecycle (that also correlates with age of head). On the other hand, female-headed households have important barriers to adaptation such as gender roles in the household and community, and also more limited skillsets.



More information:

Lazar, A.N., Adams, H., Safra de Campos, R. Vincent, K., Nicholls, R.J., Adger, W.N., Rocky, M.H. 2018. How gender affects household decisions to adapt or migrate due to environmental risk: A Bayesian network model for coastal Bangladesh. In preparation.

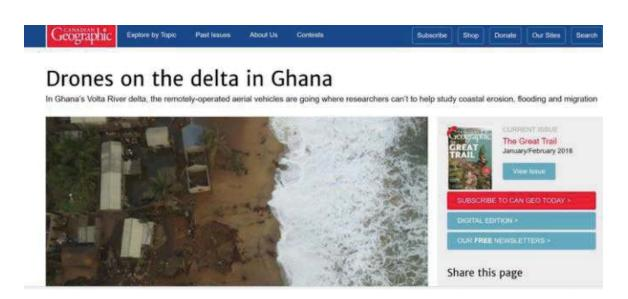


#### RAISING THE PROFILE OF DELTA RESIDENTS WITH PARLIAMENTARIANS (VOLTA)

Rates of coastal erosion in the Gulf of Guinea (including in the Volta delta) are significant, and up to 8m per year in places. In places where there are no structural adaptations in place, the rapidly eroding coastline creates pressures for delta residents whose houses and land are regularly flooded or destroyed. The DECCMA Ghana team, under the leadership of Professor Kwasi Appeaning-Addo, has been using drones to monitor coastal erosion and flooding in the delta. Residents

of affected districts have long lobbied for coastal protection or resettlement options. The powerful visual imagery of flooding has been sufficient to motivate the Keta MP to take up this issue in the District Assembly, where options are currently being considered.

This work has been highlighted in features in Canadian Geographic, Scidev.net, and presented to the Forum of the Standing Committee on Finance of the UNFCCC in September 2016.



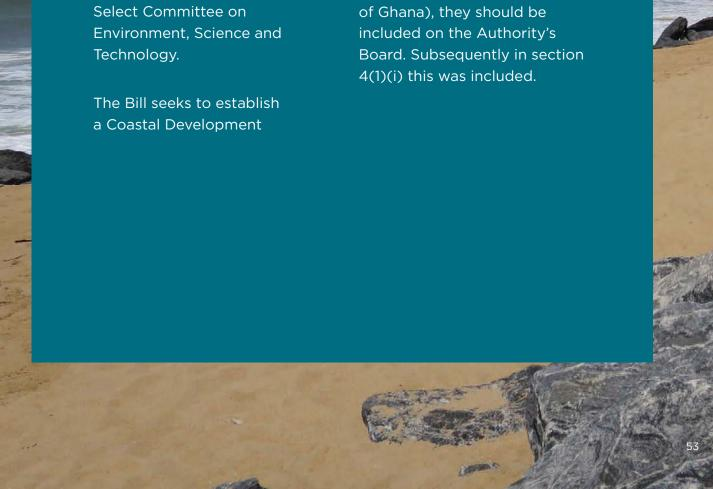
## INPUTS TO THE COASTAL DEVELOPMENT AUTHORITY BILL (VOLTA)

Section 4(1)(i) of Act 961 (Coastal Developent Authority), assented on January 2, 2018, states the requirement that "two persons with relevant expertise in coastal development should be nominated as members of the board".

Parliamentarian Hon. Clement Humado is the chair of the DECCMA Ghana National Expert Advisory Group and a member of the Parliamentary Select Committee on Environment, Science and Technology. Authority to provide a framework for enhanced and coordinated economic and social development of the districts and communities within the coastal areas of Ghana namely, which includes the Volta delta.

In a submission, Hon. Humado noted that, since there are experts in coastal development and population studies in the tertiary institutions (specifically the University of Ghana), they should be included on the Authority's Board. Subsequently in section 4(1)(i) this was included.





## REQUESTED TO PROVIDE INPUTS TO POLICY AND HIGHLIGHTING DELTA MIGRATION (MAHANADI)

DECCMA is committed to providing policy support to create the conditions for sustainable, gender-sensitive adaptation in deltas. The DECCMA India team in the Mahanadi delta, through consortium members Sansristi and the Chilika Development Authority, has actively engaged with stakeholders in the Odisha state government.

As a result of this engagement, the DECCMA India team was invited to provide comments into the second Odisha State Action Plan on Climate Change 2018-23. Whilst gender was minimally considered, as a result of DECCMA's inputs and research findings the plan now

contains a separate chapter on gender.

Through its engagement with government, DECCMA has also provided inputs on climate change perspectives to the draft versions of the National Policy on **Empowerment of Women 2016** and highlighted the importance of delta out-migration. Prior to DECCMA's research it was assumed that migration only occurred in the western droughtprone districts with migration to the fertile delta land for agriculture near the coast. In fact all rural areas in the Mahanadi are losing people.

More information:

DECCMA's contribution to the change in the content of the Action Plan ( )



#### PARTNERSHIP WITH THE WEST BENGAL STATE DEPARTMENT OF ENVIRONMENT (INDIAN BENGAL DELTA)

The West Bengal State Department of Environment was significantly convinced of the importance of vulnerability, migration and adaptation to jointly host a stakeholder workshop with DECCMA (and this brought increased attendance of other government departments).



#### **CAPACITY BUILDING**

Building the capacity of early career researchers has been a priority for DECCMA. Throughout the lifetime of the project, 16 men and 17 women have undertaken postgraduate studies for Masters or Doctoral degrees as part of the project, and many more have gained experience as research assistants.

Specialist training has been run under several themes, from land cover mapping (by FAO), to input-output economics (by the BC3 Basque Centre for Climate Change), and the development of Bayesian network models and integrated assessment models (by the University of Southampton). Exchange and field visits have also taken place among all the research teams.

Early career researchers have been encouraged to present their work in fora both within and outside the consortium. Poster competitions were held during our six monthly consortium meetings, with prizes that included support for international conference attendance. Over two thirds of conference papers by the DECCMA India team were presented by early career researchers.

DECCMA team members have won competitive funding to develop their research skills, either through full time studies, summer schools, or exchange visits. Mohammad Rashed Bhuiyan was awarded a Commonwealth Shared Scholarship to study for an MSc in Sustainable Development at the University of Exeter in the 2018-19 academic year. Shouvik Das was selected to participate in the Hugo Observatory EDGE Summer School on environmental changes and migration. DECCMA India coordinator Sumana Banerjee won an IDRC Climate Change Leaders Award and spent three weeks in the UK to develop her project management and research communication skills to support climate change research in India.

DECCMA PhD graduates are continuing their research careers: for example Dr Kwame Owusu-Daaku is an assistant professor at the University of West Florida; and Dr Gregory Cooper has a postdoctoral research position at the School of African and Oriental Studies, University of London.

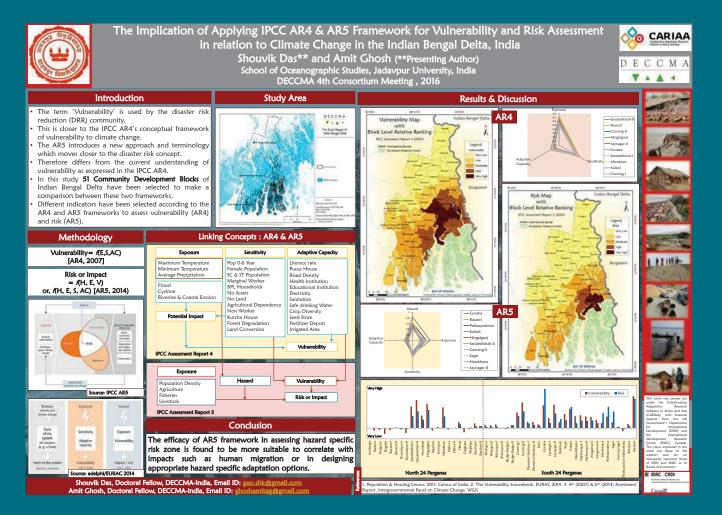
Selected postgraduate theses include:

- ▲ Gender, vulnerability to environmental change and migration in the Volta delta, Ghana (PhD, Donatus Yaw Atiglo)
- ▲ Sea defence systems as an adaptation to climate change in the Volta River delta, Ghana (PhD, Kwame Owusu-Daaku)
- ▲ Investigation on polderization-induced water logging and feasible adaptation measures within Dumuria Upazila under Khulna District, Bangladesh (MSc, Shanjida Noor)
- ▲ Potentiality of sediment flux to offset relative sea level rise in the Ganges-Brahmaputra-Meghna delta (MSc, Mahmida Tul Urmi)
- ▲ Socio-ecological tipping points in world deltas (PhD, Gregory Cooper)

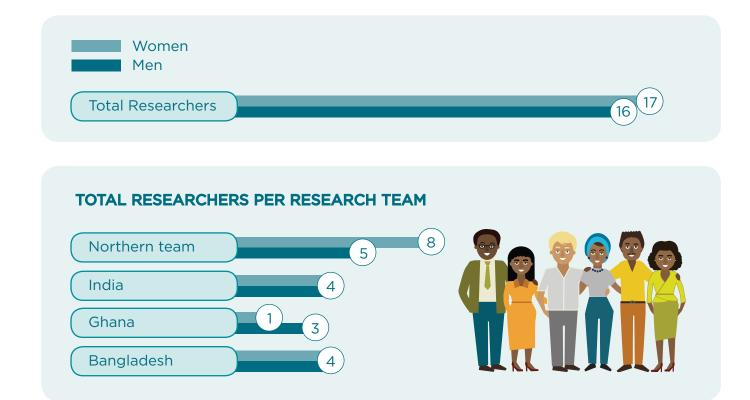
DECCMA research has helped to shape the ongoing agenda of sustainability science and built the capacity for ongoing interdisciplinary engagement. Continuing funded research, for example, focuses on the role of new migrant populations in planning for safe and sustainable cities. This work is focussed on Chattogram in the delta of Bangladesh and involves the University of Exeter with University of Dhaka DECCMA partners and is funded by UK ESRC and DFID under their Development Frontiers programme. Further global research on the fundamental relationship between migration, mobility and sustainability is being funded by an international research programme on Transformations to Sustainability and involves partners from Exeter, Dhaka and Ghana with international partners in the US, Sweden, Netherlands and Belgium.



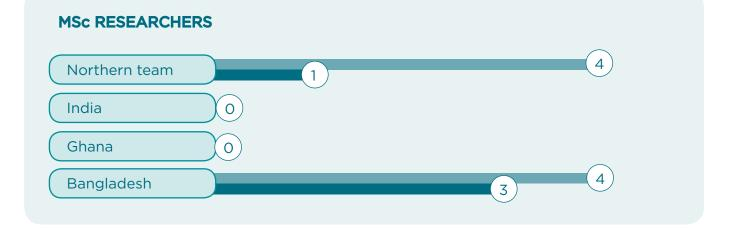
A DECCMA researcher presents his poster at the 4th consortium meeting, Southampton, January 2016



#### **CAPACITY BUILDING**







## JENNIFER AYAMGA, PhD STUDENT, UNIVERSITY OF GHANA



As a DECCMA team member, Jennifer's research has centred on integrated analysis of the impact of climatic and nonclimatic factors on agricultural livelihoods in the Volta Delta. "The objective is to understand agro-ecological systems in the delta in the context of transformational changes in climatic and nonclimatic systems. Based on this understanding, I am developing a model that will predict the impacts of climate change and non-climatic determinants of agricultural livelihood in the Volta delta. The model should help vulnerable people adapt their practices to the changing scenarios of both climatic and non-climatic determinants of crop production and inform policy formulation," she says. To ensure that her research is used by the target audience, she has been adopting DECCMA's approach of involving key stakeholders from the beginning to the end of her research process.

On her broader DECCMA experience, Jennifer says,

"Working with DECCMA has been a great opportunity for me to grow and learn. I have been mentored by highly qualified scientists in different fields, who are passionate about what they do. It has really had a positive impact on me." She has also had the opportunity to attend training on modelling techniques in Ghana, the UK and Bangladesh. These training sessions have helped her to refine the theoretical foundation of her research and develop essential technical skills.

Looking to the future, Jennifer's long-term goal is to be a faculty member at a university in Ghana, where she can use her skills to teach, research, and mentor students. "Through my involvement with DECCMA I have developed a deep interest in understanding the vulnerabilities of communities and related livelihoods systems to climate change and adaptive capacity for resilience. I would be immensely gratified to contribute to building knowledge in these areas."

#### SHOUVIK DAS, PhD STUDENT, JADAVPUR UNIVERSITY INDIA



Shouvik Das is a PhD student at Jadavpur University in Kolkata. investigating environmental change, vulnerability and migration. There are uncertainties in how the scale and nature of environmental migration may vary in the future, and how this is different from migration driven by economic, political or socio-cultural reasons. "My PhD research attempts to unpack this by tracking migrants from the sending areas to the receiving areas through household surveys. The study combines secondary data analysis along with application of geo-informatics and modelling to develop appropriate criteria to examine the relationship between the environment and migration", he says.

As well as undertaking his own research, Shouvik has had the opportunity to present my work in international conferences (including in Cape Town), participate in a

several cross-CARIAA annual

learning reviews. He has played a key role in the DECCMA team, with particular involvement in the migration work package. He says "I have contributed towards demographic analysis, production of vulnerability and risk maps, survey design and implementation, qualitative and quantitative data analysis, and preparation of working papers and peer reviewed journal articles."

Shouvik highlights that "being part of an international research project like DECCMA project enabled me to learn from and collaborate with leading researchers in the fields of migration, vulnerability and global environmental change from international universities and institutions". The knowledge, skills and network will likely help him achieve his future ambition of progressing his academic career in an international university as a post-doctoral researcher after submission of his PhD.

#### PROFESSIONAL TRAINING, SUMANA BANERJEE, DECCMA INDIA COORDINATOR



"Management appeals to me and working for a research project has provided an added bonus since the scope of learning is vast - learning from the research, exchanging lessons within team members, and learning from the community. DECCMA has been a learn-as-yougo experience where I have learnt a lot but often wondered if formal training could make things easier for me.

In June 2017 I had the opportunity to undertake such training in project management, communications and research for impact during three weeks at the Universities of Southampton and Exeter in the UK through an IDRC Climate Change Leaders Award.

I have learnt ways how to better work in teams and extract the best out of teamwork. This training has opened more structured and planned approaches which can be adopted not only for managing projects but for personal use as well. I have been initiated into the ways of motivating researchers to filter out key messages from their research and fine tuning those for communication to stakeholders. I have also subsequently obtained my PRINCE2 Foundation & Practitioner 2017. Overall, I feel more confident managing a research team after undergoing this training.

Climate change is affecting environmental systems globally and India being geographically diverse is no exception. To tackle the wrath of climate change, research and action projects are seeing the light of the day. I wish to implement the lessons from this activity by working as a project manager in other climate change research projects in the future."

#### **OUTPUTS**

(for updates see www.deccma.com)

#### **Publications**

Adger, W.N., Safra de Campos, R. and Mortreux, C. 2018. Mobility, displacement and migration and their interactions with vulnerability and adaptation to environmental risks. In McLeman, R and Gemenne, F. eds. Routledge Handbook of Environmental Displacement and Migration. Routledge, 438p.

Adger, W. N. and Fortnam, M. 2018 Interactions of migration and population dynamics with ecosystem services. In Schreckenberg, K., Mace, G. and Poudyal, M. (eds). <u>Ecosystem Services and Poverty Alleviation: Trade-offs and Governance</u>. Routledge: London, 77-93.

Ahsan, M.S., Islam, M.A., Rahman, M.M. and Rahman, M.R. 2017. Shrimp farmers' competence and training needs on climate change adaptation.

A case study from southwest coastal Bangladesh. Proceedings of the International Conference on Climate Change 1, 1-9.

Akber, M.A., Islam, M.A., Ahmed, M., Rahman, M.M., and Rahman, M.R. 2017. Changes of shrimp farming in southwest coastal Bangladesh. Aquaculture International 25(5), 1883-1889.

Appeaning-Addo, K., Jayson-Quashigah, P-N., Codjoe, S.N.A. and Martey, F. 2018. <u>Drone as a tool for coastal flood monitoring in the Volta Delta, Ghana</u>. Geoenvironmental Disasters 5, 17.

Appeaning-Addo, K., Nicholls, R.J., Codjoe, S.N.A. and Abu, M. 2018. <u>A</u>
<u>Biophysical and Socioeconomic Review of the Volta Delta, Ghana</u>. Journal of Coastal Research 34(5), 1216-1226.

Arto, I., García-Muros, X. Cazcarro, I., González-Eguino, M., Markandya, A. and Hazra, S. 2019. <u>The socioeconomic future of deltas in a changing environment.</u> Science of the Total Environment 648, 1284-1296.

Barnett, J. and Adger, W.N. 2018. <u>Mobile worlds: Choice at the intersection of demographic and environmental change.</u> Annual Review of Environmental Resources 43, 245–65.

Brown S., Nicholls R.J, Lázár A., Sugata H., Appeaning Addo K., Hornby D.D., Hill C., Haque A., Caesar J. and Tompkins E., 2018. What are the implications of sea-level rise for a 1.5°C, 2°C and 3°C rise in global mean temperatures in vulnerable deltas? Regional Environmental Change 18(6), 1829-1842.

Cazcarro, I., Arto, I., Hazra, S., Bhattacharya, R.N., Adjei, P.O-W., Ofori-Danson, P.K., Asenso, J.K., Amponsah, S.K., Khondker, B., Reihan, S. and Hosser, Z. 2018. <u>Biophysical and socioeconomic state and links of deltaic areas vulnerable to climate change: Volta (Ghana), Mahanadi (India) and Ganges-Brahmaputra-Meghna (India and Bangladesh).</u> Sustainability 10(3), 893.

Cooper, G., and Dearing, J., 2018. <u>Modelling future safe and just operating spaces in regional social-ecological systems</u>, Science of the Total Environment.

Cundill, G., Harvey, B., Tebboth, M., Cochrane, L., Currie-Alder, B., Vincent, K., Lawn, J., Nicholls, R.J., Scodanibbio, L., Prakash, A., New, M., Wester, P., Leone, M., Morchain, D., Ludi, E., DeMaria-Kinney, J., Khan, A. and Landry, M.E., 2018. <u>Large-Scale Transdisciplinary Collaboration for Adaptation Research</u>: Challenges and Insights. Global Challenges.

Duncan, J. M., E. L. Tompkins, J. Dash, and B. Tripathy. 2017. <u>Resilience to hazards: rice farmers in the Mahanadi Delta, India.</u> Ecology and Society 22(4), 3.

Dunn, F.E., Nicholls, R.J., Darby, S.E., Cohen, S., Zarfl, C. and Fekete, B.M. 2018. <u>Projections of historical and 21st century fluvial sediment delivery to the Ganges-Brahmaputra-Meghna, Mahanadi and Volta delta.</u> Science of the Total Environment 642, 105-116.

Fernandes, J.A., 2018. Chapter 13: Climate change impacts, vulnerabilities and adaptations: Southern Asian fisheries in the Arabian Sea, Bay of Bengal and East Indian Ocean. In Barange, M., Bahri, T., Beveridge, M., Cochrane, K., Funge-Smith, S., Poulain, F. (Eds.). Impacts of Climate Change on fisheries and aquaculture: Synthesis of current knowledge, adaptation and mitigation options. FAO Fisheries Technical Paper 627. Rome, FAO.

Ghosh, A.K., Banerjee, S and Naaz, F. 2018. <u>Adapting to climate change-induced migration</u>. Women in the Indian Bengal delta. Economic and Political Weekly 53(17).

Hossain, M.A.R., Ahmed, M., Ojea, E. and Fernandes, J.A. 2018. <u>Impacts and responses to environmental change in coastal livelihoods of southwest Bangladesh</u>. Science of the Total Environment 637-638, 954-970.

Hossain, M.A.R., Das, I., Genevier, L., Hazra, S., Rahman, M., Barange, M. and Fernandes, J.A. 2018. <u>Biology and fisheries of Hilsa shad in Bay of Bengal.</u> Science of the Total Environment 651(2), 1720-1734.

Islam, M.A., Akber, M.A., Ahmed, M., Rahman, M.M. and Rahman, M.R. 2018. Climate change adaptations of shrimp farmers: a case study from southwest coastal Bangladesh, Climate and Development.

Janes, T., MacGrath, F., Macadam, I. and Jones, R. 2019.

Science of

the Total Environment 650(1), 1499-1520.

Kebede, A.S., Nicholls, R.J., Allan, A., Arto, I., Cazcarro, I., Hill, C.T., Hutton, C.W., Kay, S., Lázár, A.N., Macadam, I., Fernandes, J.A., Palmer, M., Suckall, N., Tompkins, E.L., Vincent, K. and Whitehead, P.W., 2018.

Science of the Total Environment 635, 659-

672.

Khan, S., Sinha, R., Whitehead, P., Sarkar, S. Li, J. and Futter, M.N. 2018.

Hydrological Sciences Journal 63(5), 763-782.

Khan, M.W.R., Akber, M.A., Islam, M.A., Rahman, M.M. and Rahman, M.R. 2018. Assessment of ecosystem service value in southwest Bangladesh. In Selim, S.S., Saha, S.K., Sultana, R. and Roberts, C (eds). The Environmental Sustainable Development Goals in Bangladesh, Routledge.

Lauria, V., Das, I., Hazra, S., Cazcarro, I., Arto, I., Kay, S., Ofori-Danson, P., Ahmed, M., Hossain, A.R., Barange, M. and Fernandes, J.A. 2018.

Science of the Total Environment 640-641, 1566-1577.

Li, J., Whitehead, P.G., Appeaning-Addo, K., Amisigo, B., Macadam, I., Janes, T., Crossman, J., Nicholls, R.J., McCartney, M. and Rodda, H.J.E. 2018.

Science of the Total Environment 637-638, 1069-1080.

Li, J., Whitehead, P.G., Rodda, H., Macadam, I. and Sarkar, S. 2018.

Science of the Total Environment

637-638, 907-917.

Morchain, D., Prati, G., Kelsey, F. and Ravon, L. 2015.

? Gender and

Development 23(3), 481-496.

Mortreux, C., Safra de Campos, R., Adger, W.N., Ghosh, T., Das, S., Adams, H. and Hazra, S. 2018.

Global Environmental Change

50, 123-132.

Mukhopadhyay, A., Ghosh, P., Chanda, A., Ghosh, A., Ghosh, S., Das, S. Ghosh, T. and Hazra, S. 2018.

Science of the

Total Environment 637-638, 717-729.

Nicholls, R.J., Hutton, C.W., Adger, W.N. and Hanson, S.E. (eds) 2019. Deltas in the Anthropocene. Palgrave.

Owusu-Daaku, K.N. 2018. (Mal) Adaptation opportunism: when oth

Local Environment. The International Journal of Justice and Sustainability 23(9), 934-951.

Pathak, D., Whitehead, P.G., Futter, M.N. and Sinha, R. 2018.

Science of the Total Environment 637-638, 201-215.

Rao, N. and Hans, A. 2018.

Economic and Political Weekly 53(17).

Rahman, M., Dustegir, M., Karim, R., Haque, A., Nicholls, R.J., Darby, S.E., Nakagawa, H., Hossain, M., Dunn, F.E. and Akter, M. 2018.

Science of the Total Environment 643, 1054-1064.

Rahman Khan, M.W., Akber, M.A., Islam, M.A., Rahman, M.M. and Rahman, M.R. 2018. Assessment of Ecosystem Service Value in Southwest Coastal Bangladesh. In Selim, S.S., Saha, S.K., Sultana, R. and Roberts, C. eds.

Routledge.

Saha, D., Hossain, M.S.S., Mondal, M.S. and Rahman, R. 2016. Acquainties

Journal of Modern Science and Technology 4(1), 63-74.

Suckall, N., Tompkins, E.L., Nicholls, R.J., Kebede, A.S., Lázár, A.N., Vincent, K., Allan, A., Chapman, A., Rahman, R., Ghosh, T., Hutton, C. and Mensah, A. 2018.

ons for deltas. Science of the Total Environment

633, 946-957.

Tompkins, E.L., Vincent, K., Nicholls, R.J. and Suckall, N. 2018.

WIREs Climate Change c545.

Welch, A.C. Nicholls, R.J. and Lázár, A.N. 2017.

Elementa 5, 49.

Whitehead, P.G., Jin, L., Macadam, I., Janes, T., Sarkar, S., Rodda, H.J.E., Sinha, R. and Nicholls, R.J. 2018.

Science of

the Total Environment 636, 1362-1372.

Whitehead, P., Bussi, G., Hossain, M.A., Dolk, M., Das, P., Comber, S., Peters, R., Charles, K.J., Hope, R., and Hossain, R. 2018. <u>Restoring water quality in the polluted Turag-Tongi-Balu river system, Dhaka: Modelling nutrient and total coliform intervention strategies, Science of the Total Environment 633, 946-957.</u>

#### Working papers

Adjei, P. O-W., Cazcarro, I., Arto, I., Ofori-Danson, P.K., Asenso, J.K., Codjoe, S.N., Appeaning Addo, K. and Amponsah, S.K., 2018. <u>Biophysical and Socioeconomic State of the Volta Delta Region of Ghana from the Perspectives of Gender and Spatial Relations.</u>

Allan, A., Hissen, N.F., Ghosh, A., Samling, C.L., Tagoe, C. A., Nelson, W., Mensah, A., Salehin, M., Mondal, Md. S., Spray, C. 2015. <u>WP1 - Stakeholder Mapping Consolidated Fast Track</u>.

Atiglo, Y. and Codjoe, S. 2015. <u>Migration in the Volta Delta: a review of the</u> literature.

Cazcarro, I. and Arto, I. 2016. <u>Hybrid (survey and non-survey) methods for the construction of subnational/regional IO tables with insights for their construction for Deltaic environments.</u>

Begum, A. 2017. Review of migration and resettlement in Bangladesh: effects of climate change and its impact on gender roles.

Bhuiyan, M.R.A and Siddiqui, T. 2015. <u>Migration in the Ganga-Meghna-</u> Brahmaputra Delta: a review of the literature.

Chapman, A., Tompkins, E.L., Vincent, K., Day, S. 2016. <u>A framework for the</u> design and evaluation of adaptation pathways in large river deltas.

Dey, S., Ghosh, A.K. and Hazra, S. 2016. <u>Review of West Bengal State</u> Adaptation Policies, Indian Bengal Delta.

Ghosh, A.K., Hazra, S. and Dey, S. 2016. <u>Review of national adaptation policies</u>, India.

Haq, I., Omar, M.A.T., Zahra, Q.A. and Jahan, I., 2018. <u>Evaluation of Adaptation</u> Policies in GBM Delta of Bangladesh.

Hazra, S., Cazcarro, I., Arto, I., Bhattacharya, R. 2016. <u>Biophysical and Socioeconomic State of the Mahanadi Delta Region of India from the Perspectives of Gender and Spatial Relations.</u>

Hazra, S., Dey, S. and Ghosh, A.K. 2016. <u>Review of Odisha State Adaptation Policies, Mahanadi Delta.</u>

Hazra, S., Cazcarro, I., Arto, I. and Bhattacharya, R.N., 2018. <u>Biophysical and Socioeconomic State of the Indian Bengal Delta Region of India from the Perspectives of Gender and Spatial Relations.</u>

Hissen, N.F., Allan, A.A., Ghosh, A.K., Salehin, M., Nelson, W. and Mensah, A. 2015: Report on the 1st Round of Stakeholder Engagement.

Janes, T. and Macadam, I. 2017. <u>Selection of climate model simulations</u> for the DECCMA project.

Khondker, B., Reihan, S., Cazcarro, I., Arto, I. and Hossen, Z., 2016. Biophysical and socioeconomic state of the Ganges-Brahmaputra-Meghna (GBM) region of Bangladesh from the perspectives of gender and spatial relations.

Lázár, A.N., Nicholls, R.J., Payo, A., Adams, H., Mortreux, C., Suckall, N., Vincent, K., Hazra, S., Amisigo, B.S., Rahman, M., Haque, A., Adger, W.N., Hill, C.2015. <u>A method to assess migration and adaptation in deltas: A preliminary fast track assessment.</u>

Macadam, I. and Janes, T. 2017. <u>Validation of Regional Climate Model</u> simulations for the DECCMA project.

Mensah, A., Anderson, K., & Nelson, W. 2016. <u>Review of Adaptation</u> Related Policies in Ghana.

Mortreux, C. and Adams, H. 2015. <u>Setting the scene: national and deltaic</u> migration trends in India, Bangladesh and Ghana.

Mortreux, C. and Adams, H. 2015. <u>Setting the scene: climate change and resettlement in context.</u>

Ncube, S., Hissen, N., Sayan, R.C., Allan, A., Spray, C., Tompkins, E., Suckall, N., Vincent, K., Salehin, M., Ghosh, A.K., Tagoe, C.A., and Nelson, W. 2018. Barriers to climate change adaptation policy implementation.

Nicholls, R.J., Kebede, A.S., Allan, A.A., Arto, I., Cazcarro, I., Fernandes, J.A., Hill, C.T., Hutton, C.W., Kay, S., Lauria, V., Lawn, J., Lázár, A.N., Macadam, I., Palmer, M., Suckall, N., Tompkins, E.L., Vincent, K. and Whitehead, P. 2017. The DECCMA Integrated Scenario Framework:

A Multi-Scale and Participatory Approach to Explore Migration and Adaptation in Deltas.

Samling, C.L., Ghosh, A.K., Hazra, S. 2015a. <u>Resettlement and</u> Rehabilitation: Indian Scenario.

Samling, C.L., Das, S. and Hazra, S. 2015b. <u>Migration in the Indian Bengal</u> Delta and the Mahanadi Delta: a review of the literature.

Suckall, N., Tompkins, E.L., Hutton, C., Lázár, A., Kebede, A.S., Nicholls, R., Vincent, K., Allan, A., Chapman, A, Rahman, R., and Ghosh, T. 2017. Designing adaptation policy trajectories.

Tompkins, E.L., Suckall, N., Vincent, K., Rahman, R., Mensah, A., Ghosh, T, and Hazra, S. 2017. Observed adaptation in deltas.

Tompkins, E.L., Suckall, N., Vincent, K., Rahman, R., Mensah, A., Ghosh, T, and Hazra, S. 2017. / Vincent, K. 2017. Transformational adaptation: A review of examples from 4 Vincent, K. and Cull, T. 2015. DECCMA's approach to the incorporation of Vincent, K and Cull, T. 2015. Briefs DECCMA, 2018, Challenges of Governance System in Addressing Climate DECCMA, 2018. DECCMA, 2018. DECCMA, 2018. DECCMA, 2018. DECCMA, 2018. New models of male change in the above and adaptation in the DECCMA, 2018. New assistance of the decidence of the deci DECCMA, ASSAR and HI AWARE, 2018. DECCMA, 2017. The Ganges Brahmaputra Meghna Delta: Understanding the DECCMA, 2017. The Volta Delta: Understanding the Present State of Climat DECCMA, 2017. The Mahanadi Delta: Understanding the Present State of DECCMA, 2017. The Indian Bengal Delta: Understanding the Present State of DECCMA and ASSAR, 2017. Migration: An Opportunity or Threat b PRUNE Research Brief no 1.

DECCMA, 2016.

DECCMA, 2016. Examples of Adaptation in the Indian Bengal Delta

DECCMA, 2016.

DECCMA, 2016. Examples of Adaptation in the Volta Delta, Ghana

Hazra, S., Cazcarro, I., Arto, I., Bhattacharya, R. 2016.

Hazra, S., Cazcarro, I., Arto, I., Bhattacharya, R. 2016. The economy of the

#### **Photostories**

Ava, S.K., Uddin, M.S., Rahman, A., Hossain, D., Kumar, S., Mira, S.S. and Haque, M.M.E. 2017.

Banerjee, S., Banerjee, S., Samal, R.N. and Ghosh, T. 2018.

Banerjee, S., Ghosh, T. and Thakur, S. 2018. Beekeeping and cra

Naaz, F., Das, S. and Ghosh, T. 2017. Living with change. Adapting to

Vincent, K. and Adiku, P. 2017.

Vincent, K. and Banerjee, S. 2018. The alternath of Alla. The lingering

Vincent, K. 2018.

#### Video clips

DECCMA, 2018. Unpacking resettlement: A journey from Satavava

DECCMA, 2018. Investigating migration and adaptation in the India

DECCMA, 2018. Experiences of working in a consortium

DECCMA, 2018. Crab-fattening in the Indian Bengal delta

DECCMA, 2017. Bee-keeping for livelihoods in the Indian Bengal delta

DECCMA, 2017. Sustainable livelihoods in the Volta delta, Ghana

DECCMA, 2017. Economic modelling in Bangladesh

DECCMA, 2017. Winfred Nelson on stakeholder influence and interest in Ghana

DECCMA, 2016. Out-migration and effects on women in the Mahanadi delta

DECCMA, 2016. <u>Characteristics of migration in Satjalia Island in the Indian</u> Bengal delta

DECCMA, 2016. <u>Taking a gender-sensitive approach to research on migration and adaptation</u>

DECCMA, 2016. <u>Adaptation in Bangladesh and how DECCMA is informing</u> policy processes

DECCMA, 2016. Coastal monitoring in Ghana with UAVs

DECCMA, 2016. Volta coastal flooding drone footage (February 2016)

DECCMA, 2016. Working as part of a multi-disciplinary research consortium: DECCMA experiences

DECCMA, 2016. <u>How DECCMA is investigating climate change and adaptation</u> in Bangladesh

DECCMA, 2015. DECCMA fieldtrip in the Volta delta, Ghana

DECCMA, 2014. Deltas in distress (India)

DECCMA, 2014. Climate change impact in the Volta delta

DECCMA, 2014. Climate change in the GBM delta, Bangladesh

#### Infographic

DECCMA, 2018. Deltas: Present and Future

#### Other

Delta Portal: Data, Information and Knowledge for Deltas

DECCMA, 2018. Climate change, migration and adaptation in deltas. Key findings from the DECCMA project.

#### **DECCMA TEAM MEMBERS**












International Development Research Centre Centre de recherches pour le développement international

This work was carried out under the Collaborative Adaptation Research Initiative in Africa and Asia (CARIAA), with financial support from the UK Government's Department For International Development (DFID) and the International Development Research Centre (IDRC), Canada. The views expressed in this work are those of the creators and do not necessarily represent those of DFID and IDRC or its Board of Governors.

Website: www.deccma.com

Twitter: @DECCMA





www.deccma.com

Twitter: @DECCMA